



Human occupation and ecosystem change on Upolu (Samoa) during the Holocene

William D. Gosling¹ | David A. Sear² | Jonathan D. Hassall² | Pete G. Langdon² |
Mick N. T. Bönner¹ | Tessa D. Driessen^{4,3} | Zoë R. van Kemenade¹ | Kevin Noort¹ |
Melanie J. Leng^{5,6} | Ian W. Croudace⁷ | Anna J. Bourne^{2,8} | Crystal N.
H. McMichael¹

¹Department of Ecosystem & Landscape Dynamics, Institute for Biodiversity & Ecosystem Dynamics, University of Amsterdam, Amsterdam, The Netherlands

²School of Geography & Environmental Science, University of Southampton, Southampton, UK

³Department of Physical Geography, Utrecht University, Utrecht, The Netherlands

⁴Geography & Environment, Loughborough University, Loughborough, UK

⁵National Environmental Isotope Facility, British Geological Survey, Keyworth, UK

⁶Centre for Environmental Geochemistry, Sutton Bonington Campus, University of Nottingham, Leicestershire, UK

⁷Ocean and Earth Science, National Oceanography Centre Southampton, University of Southampton, Southampton, UK

⁸School of Geography, Queen Mary University of London, London, UK

Correspondence

William D. Gosling, Department of
Ecosystem & Landscape Dynamics, Institute
for Biodiversity & Ecosystem Dynamics,
University of Amsterdam, Amsterdam, The
Netherlands.
Email: w.d.gosling@uva.nl

Funding information

Ministry of Natural Resources and
the Environment (MNRE) Division of
Environment and Conservation, Government
of Samoa; Explorers Club Exploration
Fund Grant; Gilchrist Expedition Grant;
Royal Geographical Society (with IBG)
Monica Cole Grant; Quaternary Research
Association; NERC Radiocarbon Facility,
Grant/Award Number: NRCF010001,
2004.0416, 1799.0414 and 1900.0415

Handling Editor: Mark Bush

Abstract

Aim: To track the peopling of the South Pacific and assess their impact on terrestrial and aquatic ecosystems.

Location: Upolu, Samoa.

Taxon: Terrestrial and aquatic plants.

Methods: A sedimentary record covering the last c. 10,500 years was recovered from the volcanic crater that contains Lake Lanoto'o near the centre of Upolu Island. Information on past ecological change was obtained from microscopic and macroscopic remains extracted from the sediments: charcoal (fire history), pollen/spores and plant remains (vegetation history), and lake status (algae/cyanobacteria). Information on the depositional environment and climate was obtained from geochemical and sedimentary analysis: loss-on-ignition (sediment composition), cryptotephra (volcanic eruptions) and precipitation regime (Ti/inc). The environmental history developed was compared with the archaeological record from the region.

Results: Charcoal material was found in the Lake Lanoto'o sediments at higher abundances and more frequently in samples from the period after the first archaeological evidence of people on Upolu (c. 2900–2700 years ago). No abrupt shift is recognized in the vegetation or aquatic ecosystem assemblages coincident with the arrival of people on the island.

Main conclusions: Macrocharcoal is demonstrated to be an effective proxy for detecting human occupation of Upolu around 2,800 years ago. The immediate impact of these

This is an open access article under the terms of the Creative Commons Attribution License, which permits use, distribution and reproduction in any medium, provided the original work is properly cited.

© 2020 The Authors. *Journal of Biogeography* published by John Wiley & Sons Ltd.

settlers on the vegetation seems to have been minimal; however, a subsequent opening up of the landscape is suggested through the gradual increase in ferns. The absence of any significant change in the aquatic community associated with, or after, the arrival of people on the islands suggests that humans rarely visited the lake. We suggest that on Upolu a simple model of decreasing human impact away from coastal areas is applicable.

KEYWORDS

algae, aquatic, charcoal, cyanobacteria, fire, Pacific, pollen, Polynesia, terrestrial, vegetation

1 | INTRODUCTION

Tracking the initial spread of humans around the globe allows an assessment of how humans have shaped ecosystems and landscapes. Identifying the first arrival of humans into a landscape, however, is often challenging because populations were likely small, transient and often did not produce materials that are frequently preserved (Gosden, 1993; Graves & Addison, 1995). Measures for assessing the arrival and impact of humans in ecosystems can be divided into two categories: (a) direct measures, which seek to obtain physical evidence of past human activity and (b) indirect measures, which infer past human activity from secondary observations. Aside from the discovery of sites or artefacts representing a past material culture, one of the most effective direct measures for tracking past human activity has been found to be the presence, and abundance, of ancient (fossil) charcoal found in soils or sediments (following Whitlock & Larsen, 2001). The use of charcoal to track past human activity has been shown to be particularly effective in tropical settings where natural fire is limited due to either a lack of ignition source or flammability, that is, the appearance of fire is dependent on the arrival of humans (Argiriadis et al., 2018; Burney et al., 2004; Gosling et al., 2017; Huebert & Allen, 2016).

The South Pacific Islands (Oceania) are believed to contain some of last ecosystems on Earth to be colonized by humans (Figure 1). Indirect evidence from linguistic and genomic analysis suggest that the dispersal of Austronesian-speaking peoples into Oceania began c. 5,000 calibrated years before present (cal BP) when it had reached as far as the Solomon Islands (Gray, Drummond, & Greenhill, 2009). Subsequently, people from the Bismarck Archipelago dispersed east c. 3,000 years ago and reached the easternmost islands of Polynesia within the last 1,000 years (Gray et al., 2009; Matisoo-Smith, 2015). These dates are supported by direct archaeological evidence that suggests the homonid occupation of New Guinea began during the late Pleistocene (c. 50,000 years ago; Summerhayes, Field, Shaw, & Gaffney, 2017), but that people did not reach western Polynesia until c. 2,850 cal BP (Burley, Edinborough, Weisler, & Zhao, 2015) or the easternmost islands, such as Rapa Nui (Easter Island), until c. 900–800 cal BP (Wilmshurst, Hunt, Lipo, & Anderson, 2011). The timing of human dispersal across the South Pacific in the Holocene has been linked to heightened periods of El Niño activity that elevated drought frequency and likely pushed peoples to migrate eastwards (Anderson, Gagan, & Shulmeister, 2007).

The impact of the dispersal of human populations across the South Pacific, and the interplay between humans and climatic factors,

in modifying ecosystems is the subject of ongoing debate (Kirch, 2017; Nunn, 2007; Spriggs, 2014). It is likely that ecosystems on islands in the South Pacific were impacted by removal, and addition, of resources by the first peoples (Anderson, 1952; Flenley & King, 1984; Gosden, 1993; Prebble et al., 2019; Prebble & Wilmshurst, 2009). Many South Pacific island ecosystems are also known to be sensitive to changes in moisture availability (Mueller-Dombois & Fosberg, 1998), such as those resulting from changes related to the El Niño Southern Oscillation (ENSO) (Hassall, 2017; Zhang, Leduc, & Sachs, 2014). Similarly, short-lived abiotic events such as volcanic or tsunami events have been shown to have influenced the ecosystems on small islands through burial (Spriggs, 2014) or arrival of new species via rafting (García-Olivares et al., 2017). Unravelling the different drivers of ecosystem change has become important for understanding the dynamics of natural ecosystems and for discovering the specific impacts resulting from the arrival of humans. Here we present a new c. 10,500 year record of fire and ecosystem change from Upolu (Samoa) and assess the relative importance of humans, volcanic activity and climate in shaping terrestrial and aquatic ecosystems.

1.1 | SAMOAN ARCHIPELAGO

1.1.1 | Geographical setting

The Samoan archipelago lies within the western Pacific Ocean and comprises 10 islands (13–14°S, 170–173°W). Just two islands, Savai'i and Upolu, make up 96% of the landmass (total 2,934 km²; Figure 1). The Samoan islands were formed through volcanic activity during at least the last c. 1 million years as a consequence of the movement of the Pacific Plate (Hawkins, 1976; Kear, 1967; Kear & Wood, 1959). The geology of Samoa predominantly comprises basaltic cones that have been heavily eroded during the Pliocene and early Pleistocene, and they are now buried by late Pleistocene lava flow deposits (Stearns, 1944). The last volcanic eruption in Samoa occurred on Savai'i in AD 1911 and on Upolu at some unknown time during the Holocene (Venzke, 2013). The majority of the modern Samoan flora is of Malaysian origin and can be divided into four groups broadly defined by altitude (Table 1).

The climate of the Samoan archipelago is controlled by the interplay between the South Pacific Convergence Zone (SPCZ), the Trade Winds and the Inter-Tropical Convergence Zone (ITCZ). Mean monthly minimum (23°C–24°C) and maximum (29°C–30°C) temperature are

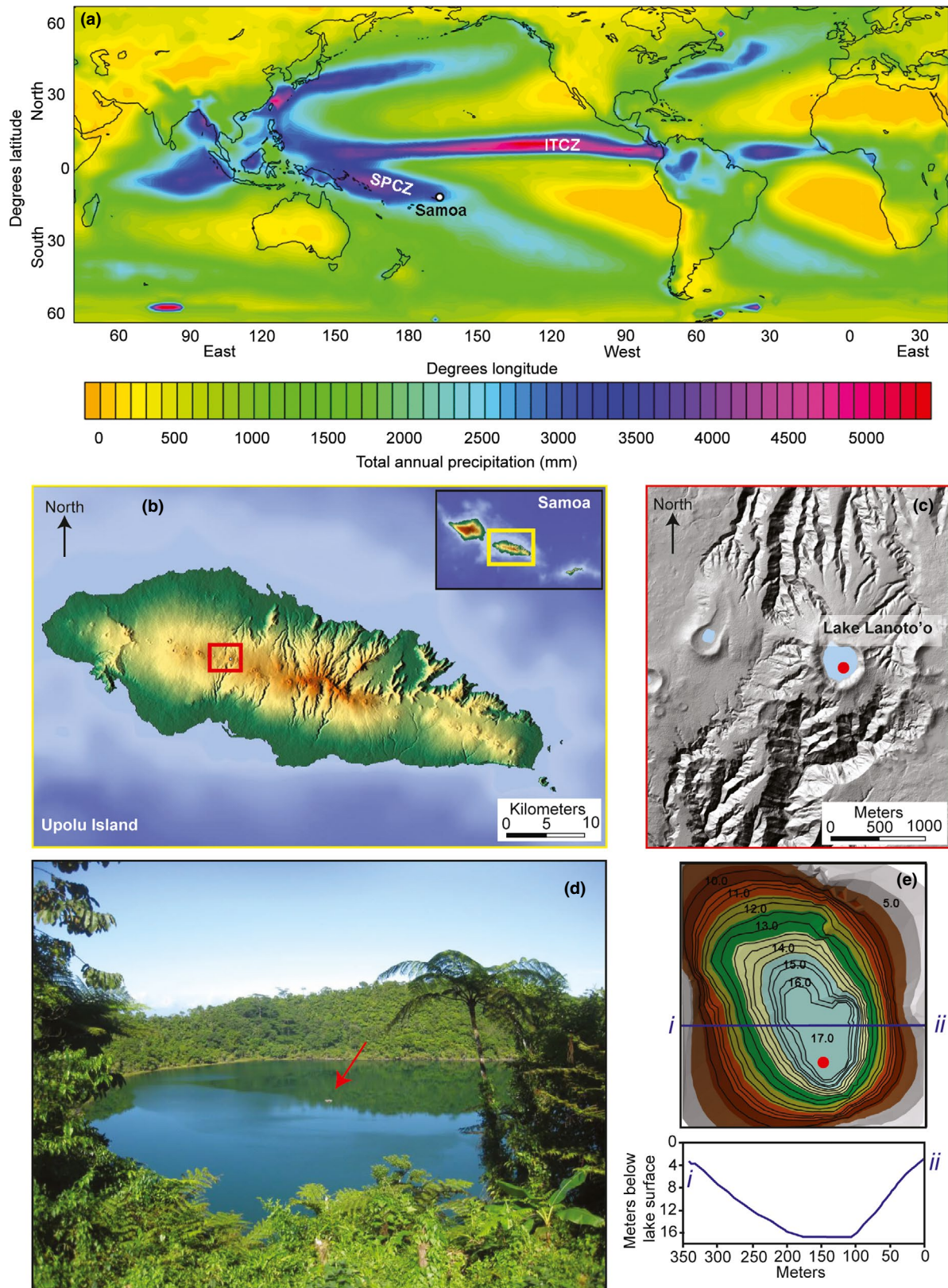


FIGURE 1 Climatic and geographical context of study region. (a) Distribution of precipitation across the globe, precipitation to the Samoan archipelago is influenced by changes in the South Pacific Convergence Zone (SPCZ) and the Inter-Tropical Convergence Zone (ITCZ) data from GPCPV2.2 (1979–2014). (b) Samoan archipelago (inset) and Upolu Island (yellow box), position of Lake Lanoto'o study site indicated by red box. (c) Topographic map of the area around Lake Lanoto'o, position of core site indicated by red dot. (d) Photograph of Lake Lanoto'o taken from the rim of the volcanic crater, position of coring platform on lake indicated by red arrow. (e) Bathymetric map (upper panel) with depth indicated in meters below lake surface, and cross section of Lake Lanoto'o (lower panel), cross section in lower panel follows the line from *i* to *ii*, position of core site indicated by red dot

TABLE 1 Summary of composition of major vegetation groups on Samoa (Olson et al., 2001)

Vegetation groups	Key taxa
Littoral	<i>Scaevola taccada</i> (Goodeniaceae), <i>Pandanus tectorius</i> (Pandanaceae), <i>Barringtonia asiatica</i> (Lecythidaceae), <i>Calophyllum inophyllum</i> (Calophyllaceae), <i>Pisonia grandis</i> (Nyctaginaceae), <i>Cocos nucifera</i> (Arecaceae)
Lowland rainforest	<i>Diospyros samoensis</i> (Ebenaceae), <i>Diospyros elliptica</i> (Ebenaceae), <i>C. inophyllum</i> (Calophyllaceae), <i>Dysoxylum samoense</i> (Meliaceae), <i>Dysoxylum maota</i> (Meliaceae), <i>Pometia pinnata</i> (Sapindaceae), <i>Planchonella samoensis</i> (Sapotaceae), <i>Syzygium</i> spp. (Myrtaceae), <i>Myristica fatua</i> (Myrtaceae)
Wet-cool montane rainforest	<i>Dysoxylum huntii</i> (Meliaceae), <i>Syzygium</i> spp. (Myrtaceae), <i>Weinmannia</i> spp. (Cunoniaceae), <i>Canarium harveyi</i> (Burseraceae), <i>Rhus taitensis</i> (Anacardiaceae), <i>Astronidium</i> spp. (Melastomataceae)
Cloud forest	<i>Reynoldsia pleiosperma</i> (Araliaceae), <i>Weinmannia samoensis</i> (Cunoniaceae), <i>D. huntii</i> (Meliaceae) and <i>Coprosma savaiiensis</i> (Rubiaceae), <i>Dicranopteris linearis</i> (Gleicheniaceae), <i>Freycinetia storckii</i> (Pandanaceae), <i>Cyathea</i> spp. (Cyatheaceae)

relatively constant throughout the year, but precipitation can vary from > 400 mm (January) to < 150 mm (July). The climate of Upolu is classified as tropical, with a mean annual temperature of 26.6°C and mean annual precipitation of c. 2,800 mm (Lagomauitumua, Seuseu, & Faasaina, 2011), with the south-east trade wind belt delivering slightly more rain to the southern region. No distinct dry season exists, but during November and April it is generally warmer and wetter with a greater frequency of tropical storms and hurricanes (Mueller-Dombois & Fosberg, 1998). Strong year-to-year climatic variation has been observed to occur related to the movement of the SPCZ during different ENSO phases, that is, the La Niña phase delivers more wet season rainfall, while the El Niño phase leads to relatively drier conditions (Lagomauitumua et al., 2011). Sedimentary archives of past climate on Samoa have been reconstructed over the Holocene and show abrupt changes in precipitation proxies interpreted to indicate regional changes in the position and intensity of the SPCZ (Hassall, 2017).

1.1.2 | Human history

The earliest evidence for human occupation of Samoa comes from radiocarbon dates associated with artefacts found at the Ferry Berth archaeological site near the coastal town of Mulifauna (Upolu) (Leach & Green, 1989; Petchey, 2001; Petchey & Kirch, 2019; Rieth & Hunt, 2008). The pottery and adze's found at the Malifauna site are characteristic of the Lapita culture (c. 2900–2700 cal BP) and are made of local material (Leach & Green, 1989). The widespread scatter of

archaeological finds (Davidson, 1969), and identification of ancient building structures through remote sensing techniques (Jackmond, Fonoti, & Tautunu, 2018), across the island indicates occupation of large areas during some period, or periods, prior to European contact in AD 1840 (110 cal BP). Current archaeological evidence from settlement sites on Upolu, however, suggest that human populations may not have moved to inland locations until late in the islands occupation: 1500–1000 cal BP (Morrison, Rieth, Dinapoli, & Cochrane, 2015), c. 595 cal BP (AD 1355) at Cog Oven and c. 315 cal BP (c. AD 1635) at Mount Olo (Jennings, Holmer, & Jackmond, 1982).

Patterns of social organization are not thought to have greatly altered through the period of human occupation of Samoa (Wallin & Martinsson-Wallin, 2007); however, a four-step sequence of settlement patterns has been suggested (Green, 2002; Morrison et al., 2015): (a) c. 2900–2700 years ago linked to Lapita decorated ceramics, (b) c. 2700–2000/1500 years ago linked to Polynesian plainware ceramics, (c) c. 1500–1000 years ago 'Samoa Dark Ages' when settlement pattern evidence is limited at the coast but is present inland and (d) c. 1000–200 years ago. The reasons behind the pre-historic changes in settlement patterns on Upolu remain ambiguous and they have not, to date, been directly associated with external factors; however, the subsequent arrival of Europeans on the islands is seen as a major driver of change (Wallin & Martinsson-Wallin, 2007).

2 | MATERIALS AND METHODS

2.1 | Study site: Lake Lanoto'o (Upolu island)

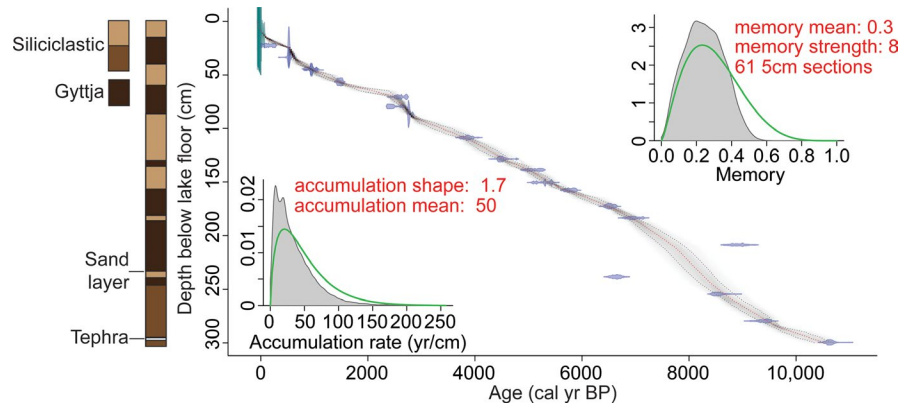
Lake Lanoto'o (171°50'W, 13°54'S) is a 0.11-km² volcanic crater lake at the centre of Upolu island c. 760 m above sea level (a.s.l.) with a catchment area of 0.23 km². The Salani volcanic deposits that define the region are thought to have formed between c. 310,000 and 64,000 years ago (Kear & Wood, 1959). Today the lake is c. 400 m diameter with a maximum depth of 17.5 m (Figure 1), in the surface layers lake water is pH 7, with a temperature of c. 27°C, oxygen saturation of 105% and a conductivity of 15 µs/cm (measured in September 2014). At c. 10-m depth, a thermocline results in a relatively abrupt change to cooler (23°C) anoxic conditions (dissolved Oxygen 10%), pH 4 and increased conductivity 21 µs/cm (Hassall, 2017). Lake Lanoto'o is boarded by steep slopes that reach up to 790 and 770 m a.s.l. to the east and west, respectively. The soils that surround the lake today contain highly weathered red lateritic clay with low silica but high TiO₂ content (Wright, 1963) and are vegetated with dense montane forest (Olson et al., 2001; Whistler, 1992).

2.2 | Sediment

2.2.1 | Core recovery

A sequence of overlapping cores was obtained from the deepest region of Lake Lanoto'o in September 2014 (Figure 1). A UWITEC gravity-type corer was used to recover the upper 60 cm. A cam-modified

FIGURE 2 Age versus depth model for Lake Lanoto'o sediment core. Green points are ^{210}Pb and ^{137}Cs CRS modeled ages. Blue symbols are bulk ^{14}C AMS dates with 2 sigma errors. All data are calibrated using SHCal13 in BACON 2.2 (Blaauw & Christen, 2011; Hogg et al., 2013)



piston corer was used to retrieve overlapping sediment cores to a depth of 302 cm below the mud–water interface (Colinvaux, Oliveira, & Moreno, 1999). All cores were stored intact in airtight tubes and kept in cold storage (+4°C) at the University of Southampton (UK). Subsamples were subsequently extracted from the cores for radiocarbon dating and palaeoecological analysis.

2.2.2 | Core analysis

The cores were correlated on the basis of sedimentary characteristics determined by loss-on-ignition (LOI), magnetic susceptibility and Itrax core scanning data (Figure 2). True core depths (cm below mud–water interface) were then re-calculated to form a single composite depth model that was, in turn, used for age versus depth modelling.

Loss-on-ignition analysis was applied to contiguous 1-cm³ subsamples (following Lamb, 2004). Whole cores were measured for volume-specific low-frequency magnetic susceptibility using a Bartington Instruments MS2K sensor at contiguous 1-cm intervals (following Dearing, 1994). Geochemical analysis was undertaken using an Itrax core scanner (Cox Analytical Systems, Gothenburg, Sweden; following Croudace, Rindby, & Rothwell, 2006) and %C and %N (used to calculate C/N) using an elemental analyser. A molybdenum tube (30 kV, 30 mA) was used to scan each core at 500-μm resolution and at 200 μm for the surface gravity core. The analytical dwell time was set at 30 s.

2.3 | Age versus depth model

Radionuclide dating was used to generate an age model for the Lake Lanoto'o sediments. For the surface gravity core, the activity of ^{137}Cs and ^{210}Pb was measured using Canberra well-type HPGe gamma-ray spectrometers (Canberra UK Ltd., Didcot, UK—now Mirion Technologies). The gamma ray spectra were acquired for 100,000 s for each contiguous 0.5 cm samples and processed using Fitzpeaks gamma deconvolving software (JF Computing, Stanford-in-the-Vale, UK). All measurements were undertaken at the Geosciences Advisory Unit (GAU)-Radioanalytical Laboratories based at the

National Oceanography Centre, Southampton (Croudace, Warwick, & Morris, 2012).

The CRS model was applied to the resulting ^{210}Pb profiles to account for variations in accumulation rate and has been used in other sites in the Pacific (following Zhang et al., 2014). Our CRS model obtained r^2 values of .91, $p < .0001$. We tested the model using the independent ^{137}Cs estimates for bomb fallout identified at 9 cm (AD 1954 ± 1) when appreciable fallout levels of ^{137}Cs in the atmosphere first occurred, and the peak at 7 cm which was ascribed to the AD 1964 ± 1 fallout peak (Croudace et al., 2012; Terry, Kostaschuk, & Garimella, 2006). The ^{210}Pb CRS model for Lake Lanoto'o produced comparative dates of AD 1953 ± 1 at 9 cm and AD 1966 ± 1 at 7.5 cm. Average accumulation rates using this model for the upper sediments in Lake Lanoto'o were 9.92 years/cm.

Radiocarbon (^{14}C) measurements were obtained from 18 bulk sediment samples using the acid-alkali-acid pre-treatment method at SUERC (Table 2). All dates were reported in conventional ^{14}C years before AD 1950, with analytical confidence expressed at the ± 1σ interval. Radiocarbon dates were calibrated to calendar ages using the SHCal13 curve for southern hemisphere (Hogg et al., 2013).

All dates were used to create an age versus depth model for Lake Lanoto'o in BACON 2.2 Bayesian modelling software (Blaauw & Christen, 2011; Figure 2). While the majority of the dates are stratigraphically consistent throughout the sequence, BACON highlights two samples (LAN14-2-2 11–12 cm and LAN14-1-3 17–18 cm) that are outliers, the former being older than expected and the latter being younger than expected.

2.4 | Palaeoecological analysis

Two different sets of subsamples were processed from the Lake Lanoto'o sediment core to extract different types of palaeoecological information: (a) microscopic remains, to reconstruct regional fire history (microcharcoal), vegetation history (pollen), lake status (algae and cyanobacteria) and volcanic eruptions (cryptotephra) and (b) macroscopic remains, to reconstruct local fire history (macrocharcoal) and local vegetation (plant remains).

TABLE 2 Radiocarbon ages obtained from Lake Lanoto'o, presented as ^{14}C years before AD 1950. The $\delta^{13}\text{C}$ is expressed as relative to the VPDB ($\delta^{13}\text{C}_{\text{VPDB}}$) from Hassall (2017). SUERC = NERC Radiocarbon facility, East Kirkbride. BETA = Beta Analytic (Miami, USA), UCIAMS = Keck-CCAMS Group (California, USA)

Laboratory ID	Sample ID	Depth below sediment surface (cm)	Material	$\delta^{13}\text{C}_{\text{VPDB}}$ (‰)	^{14}C uncalibrated age (yr BP)
UCIAMS-179834	LAN14-U2 24–25 cm	24–25	Plant macrofossil	–25.9	540 ± 15
SUERC-63980	LAN14-1-1 20–22 cm	45–46	Bulk	–22.6	1,096 ± 35
BETA-439599	LAN14-1-1 31–32 cm	56–57	Wood	–26.8	1,630 ± 30
BETA-439600	LAN14-1-1 45–46 cm	70–71	Plant	–26.7	2,570 ± 30
SUERC63981	LAN14-1-1 54–55 cm	79–80	Bulk	–24.8	2,453 ± 37
UCIAMS-179835	LAN14-1-1 61–62 cm	86–87	Plant macrofossil	–26.9	2,700 ± 20
SUERC-68884	LAN14-2-1 30–31 cm	108–109	Bulk	–25.9	3,607 ± 44
SUERC-68885	LAN14-2-1 60–61 cm	138–139	Bulk	–27.3	4,497 ± 48
SUERC-63982	LAN14-1-2 13–14 cm	128–129	Bulk	–24.2	4,064 ± 35
SUERC-63983	LAN14-1-2 35–36 cm	150–151	Bulk	–25.6	4,638 ± 36
SUERC-68886	LAN14-1-2 43–44 cm	157–158	Bulk	–25.2	5,071 ± 48
SUERC-63984	LAN14-1-2 57–58 cm	172–173	Bulk	–24.0	5,768 ± 38
SUERC-68887	LAN14-1-2 69–70 cm	183–184	Bulk	–23.4	6,128 ± 59
SUERC-68891	LAN14-2-2 11–12 cm	208–209	Bulk	–23.6	8,092 ± 77
SUERC-68892	LAN14-1-3 17–18 cm	238–239	Bulk	–24.5	5,879 ± 56
SUERC-68893	LAN14-1-3 33–34 cm	254–255	Bulk	–24.2	7,794 ± 74
SUERC-68894	LAN14-1-3 68–59 cm	279–280	Bulk	–25.7	8,462 ± 82
SUERC-63985	LAN14-1-3 77–78 cm	299–300	Bulk	–22.8	9,440 ± 40

2.4.1 | Microscopic remains: Microcharcoal, pollen, spores, algae, cyanobacteria and cryptotephra

One cubic centimetre subsamples were prepared for microscopic analysis using standard protocols (Moore, Webb, & Collinson, 1991), including density separation, acetolysis and sieving at 180 μm . A *Lycopodium* tablet (University of Lund, batch #483216, containing 18,583 grains \pm 4.1%) was added to each sample to allow the calculation of concentrations (following Stockmarr, 1971). Examination of material was done using a Leica DMBL microscope at 400 \times and 1,000 \times magnification. Microcharcoal, pollen and spores were identified and counted in parallel (32 samples). Algae and cyanobacteria were identified and counted in parallel (58 samples). Microcharcoal counts were obtained following guidelines on identification described in Whitlock and Larsen (2001). A threshold of \geq 5% of the maximum value was used as an indication of microcharcoal input over potential background (following Kelly, Higuera, Barrett, & Hu, 2011). Pollen and spore identifications were achieved through comparison with the reference collections at the University of Amsterdam and Utrecht University, and published atlases (APSA Members, 2007; Roubik & Moreno, 1991). Pollen and spore sums of > 300 grains were achieved for each sample, excluding Cyperaceae. Algae and cyanobacteria were identified through comparison with reference material at the University of Amsterdam and published atlases (Canter-Lund & Lund, 1995; van Geel, 1976, 1978; Medeanic, 2006; Pouličková, Žizka, Hašler, & Benada, 2007). Algae and cyanobacteria were counted until sums of > 300 had been achieved.

Cryptotephra layers were identified following subsampling of contiguous 5-cm long sections throughout the entire core sequence. Cryptotephra were extracted by sieving to recover the 125–25 μm fraction, and density separation using sodium polytungstate; cleaning float of 1.95 g/cm^3 , extraction float of 2.5 g/cm^3 (following Blockley et al., 2005). The supernatant of the extraction float was mounted on glass slides in Canada Balsam and scanned for the presence of glass shards under an optical microscope fitted with cross-polarizing filters. The numbers of shards were then counted and concentrations per gram of sample (dry weight) calculated. Where tephra shards were identified the sample resolution was refined to 1 cm.

2.4.2 | Macroscopic remains: Macrocharcoal, plant remains and sediment composition

In all, 86 subsamples of 1 cm^3 were prepared for macroscopic analysis through bleaching with 3% H_2O_2 on a hotplate at 150 $^\circ\text{C}$ for 15 min, and sieving at 160 μm . Identification of macrocharcoal, plant remains and sedimentary material was done simultaneously using a Leica MZ16 stereo microscope at 0.71–11.5 \times magnification. Macrocharcoal was identified based upon colour (black), shape (angularity) and breakage pattern when pressure was applied (splintering), following Whitlock and Larsen (2001). Macrocharcoal particles were counted and digitally photographed using a Fuji X-M1 camera. The images of macrocharcoal particles were analysed in ImageJ to calculate area (Rasband, 2008). A threshold of \geq 5% of the maximum

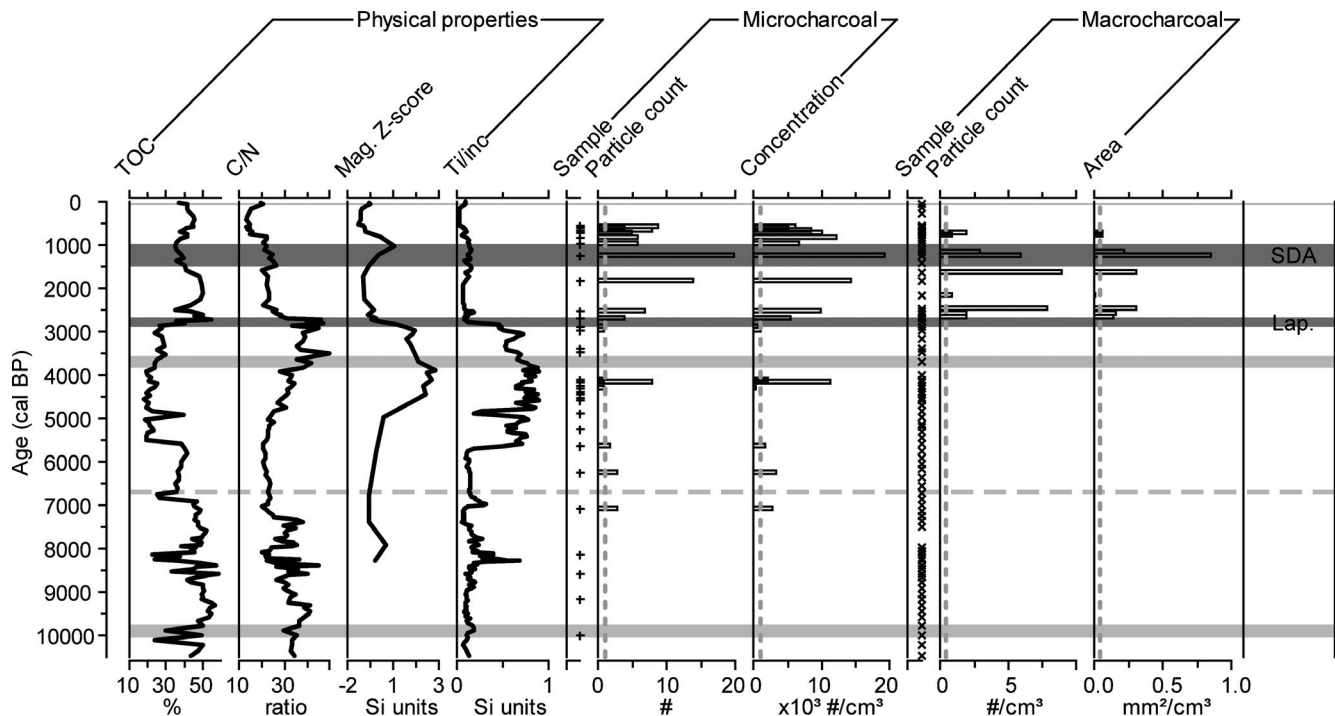


FIGURE 3 Physical properties and charcoal diagram from Lake Lanoto'o (Uplou, Samoa). Horizontal dashed grey line indicates the presence of siliceous sand ($> 160 \mu\text{m}$; c. 6,700 cal BP). Horizontal light grey bars indicate tephra layers (c. 10,063–9775, 3829–3576 and 81–62 cal BP). Horizontal dark grey bars indicated: (i) first archaeological evidence of Lapita people on Upolu c. 2900–2700 cal BP (Lap.; Petchey, 2001) and (ii) Samoan Dark Ages c. 1500–1000 cal BP (SDA; Davidson, 1979; Green, 2002; Reith & Hunt, 2008). Vertical dotted lines on the charcoal data indicated 5% of maximum abundance, values above 5% are considered to exceed the background noise (following Kelly et al., 2011). TOC = Total Organic Carbon. Mag. = Magnetic

value was used as an indication of macrocharcoal input over potential background, following Kelly et al. (2011). Plant remains identifications were achieved through reference to collections at the University of Amsterdam.

2.4.3 | Statistical analysis

Detrended correspondence analysis (DCA) was used to characterize the major trends in the pollen and spore, and algae and cyanobacteria datasets. Percentage abundance data for all taxa were used in both cases. The DCA analysis was performed in R 3.5.1 (R Core Team, 2018) using the package VEGAN 2.5-2 (Oksanen et al., 2017).

3 | RESULTS

3.1 | Sediment characteristics

The Lake Lanoto'o sediment core was found to comprise two distinct sediment types: (a) orange-coloured (Munsell 7.5YR 5/6) sediments with high titanium (Ti/inc), high magnetic susceptibility (K), high C/N ratio and low organic carbon, and (b) dark brown coloured (Munsell 7.5YR 2.5/5) sediments with low titanium (Ti/inc), low magnetic

susceptibility (K), low C/N ratio and high organic carbon (Figure 3). At one point in the core (181–180 cm, c. 6,837 cal BP), rounded silicate sand ($> 160 \mu\text{m}$) was found within the sediment in an obliquely slanting layer that extended over 7.3 cm.

3.2 | Microscopic remains

3.2.1 | Microcharcoal

Prior to the first archaeological evidence of humans on Upolu (c. 2,800 cal BP), microcharcoal was found in six of the 19 samples examined (32%), while in the post-occupation period 13 out of 14 samples were found to contain microcharcoal (93%). Furthermore, the older samples contained low abundances (mean 1,199 particles/cm³) of microcharcoal when compared with the more recent period (mean 7,848 particles/cm³) (Figure 3). One sample in the pre-archaeology period contains an abundance of microcharcoal equivalent to the post-archaeology period; c. 11,400 particles/cm³ at c. 4,200 cal BP.

3.2.2 | Pollen and spores

Throughout most of the last c. 10,500 years Moraceae/Urticaeae (mean 14%), monolet spores (13%), Myrtaceae (12%) and

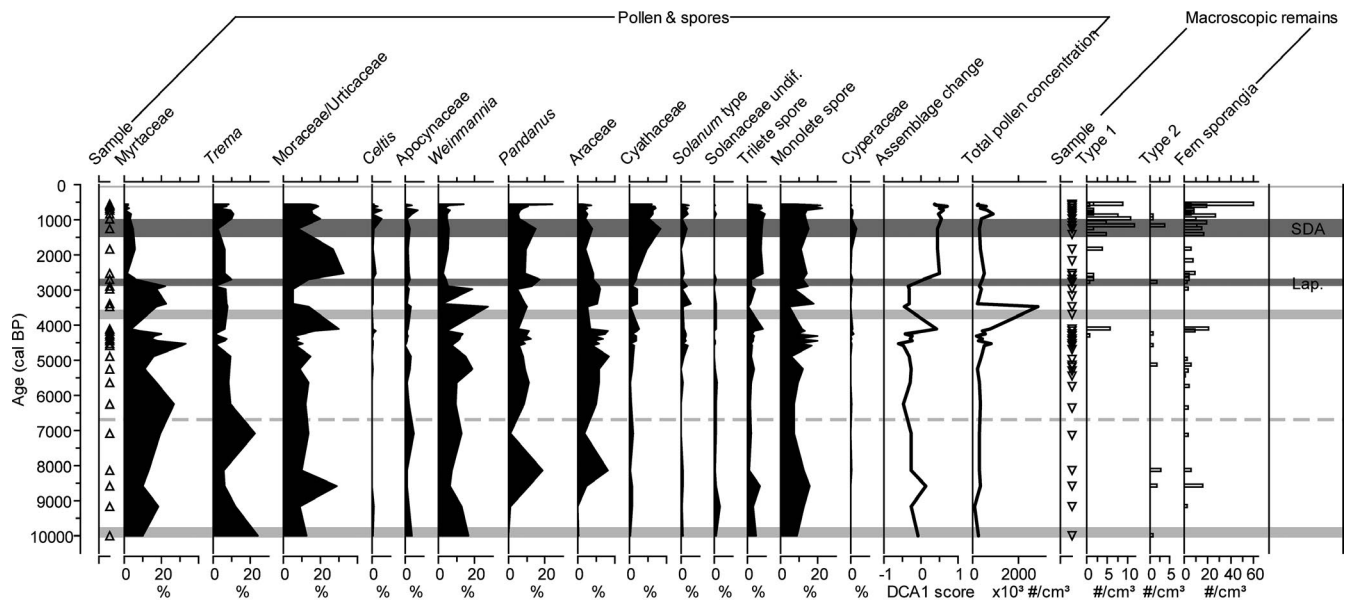


FIGURE 4 Summary diagram for pollen, spore and macroscopic remains from Lake Lanoto'o (Uplou, Samoa). Pollen and spore taxa shown represent all taxa occurring at > 5% in at least one sample. For images of macroscopic remains see Appendix 1. Notation follows Figure 3

Weinmannia (9%) have been major components of the pollen/spore assemblage at Lake Lanoto'o (Figure 4). Large variations in abundance, however, are observed in a number of taxa before, and after, the first archaeological evidence of humans on Upolu, notably: Myrtaceae (range 1%–33%), Moraceae/Urticaceae (5%–32%), *Weinmannia* (2%–27%) and *Pandanus* (0%–24%). Following the archaeological evidence of humans on Upolu, it is notable that Myrtaceae does not reach above 5%, while Cyathaceae gradually increases from around 4% at c. 3,000 cal BP up to over 10% by c. 1,200 cal BP. There is no observed change in the concentration of pollen/spores within the sediment coincident with the first archaeological evidence of humans on Upolu, but changes in abundance of taxa indicate the largest sustained change in the pollen assemblage in the last c. 10,500 years (DCA1 scores, Figure 4).

3.2.3 | Algae and cyanobacteria

Algae and cyanobacteria were found in high concentrations (mean 1,500,000 per cm³) throughout the Lake Lanoto'o sediment core, except for the period between c. 6500 and 5300 cal BP when concentrations drop dramatically (< 250,000 per cm³) (Figure 5). During periods of high concentration, the algae and cyanobacteria assemblage is comprised predominantly of *Botryococcus* (11%–50%). During the period of low concentration, the assemblage mainly comprises four types of algae/cyanobacteria that have not been taxonomically assigned: Type 128A (up to 25%), Type 128B (up to 54%) and Type A (up to 21%; van Geel, 1976, 1978). There is no change observed in the algae and cyanobacteria community coincident with the first archaeological evidence of humans on Upolu.

3.2.4 | Tephra

Cryptotephra particles were found in three samples from the Lake Lanoto'o sediment core at 292–287 cm (c. 10,063–9775 cal BP), 109–104 cm (3829–3576 cal BP, 1879–1626 BC) and 14–13 cm (81–62 cal BP, AD 1869–1888; Figure 2). Within these samples between 70 and 10,000, tephra particles per gram were found.

3.3 | Macroscopic remains

3.3.1 | Macrocharcoal

Macrocharcoal is absent from the Lake Lanoto'o sediments prior to the earliest archaeological record of humans on the island around c. 2,800 years ago (Figure 3). Within the last c. 2,800 years, macrocharcoal fragments were found in nine of the 32 (28%) samples analysed. Macrocharcoal particle counts within the last c. 2,800 years ranged from 0 to 9, with the maximum area of charcoal recorded occurring at c. 1,200 cal BP (0.86 mm²); all but one of the occurrences of macrocharcoal exceeded 5% of the maximum area value (0.04 mm²).

3.3.2 | Plant remains

Three types of macroscopic plant remains were identified within the sediments from Lake Lanoto'o. One of these was identified as fern sporangia, whereas the other two were identified as seeds from an unknown plant (Appendix 1). The fern sporangia and Type-2 plant remain from Lake Lanoto'o were present intermittently throughout the entire record. The Type-1 plant remains first appears in the Lake Lanoto'o record c. 4,200 cal BP.

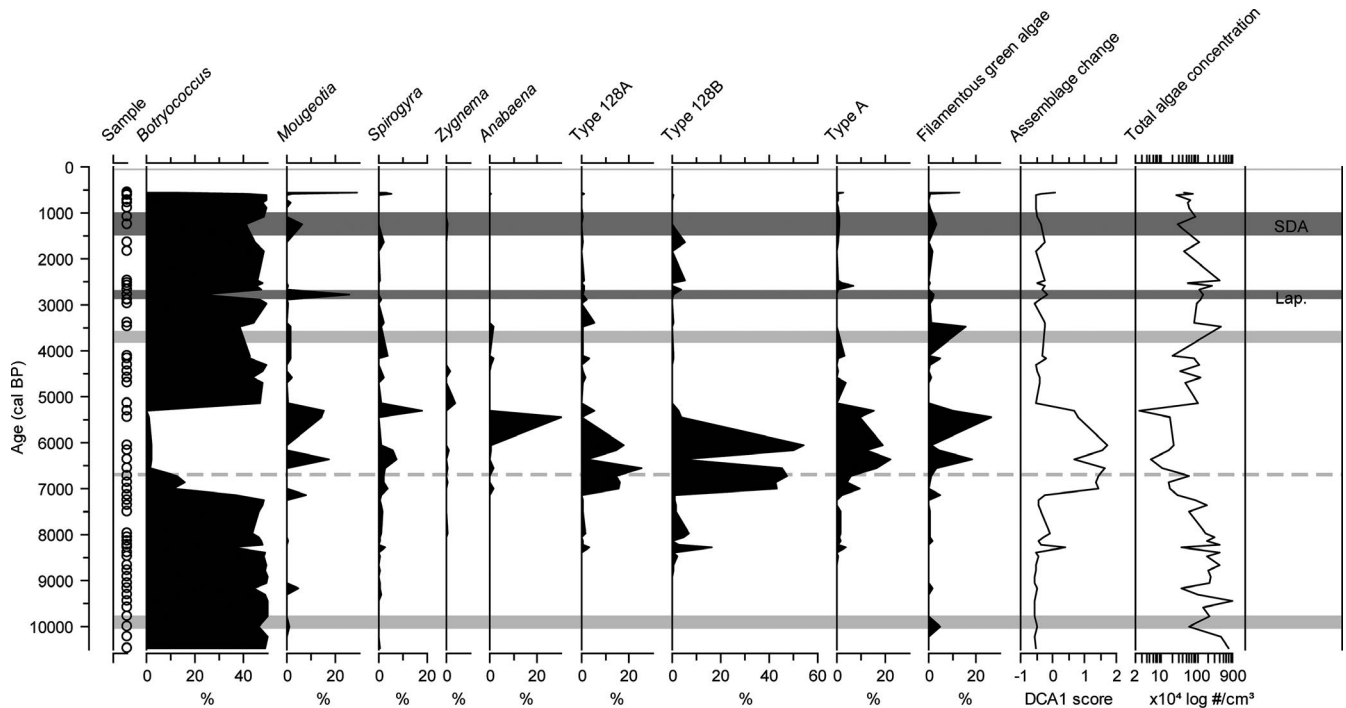


FIGURE 5 Summary algal and cyanobacterial diagram from Lake Lanoto'o (Uplou, Samoa). Notation follows Figure 3

4 | DISCUSSION

4.1 | Fire and the human occupation of Upolu

Macro- and microcharcoal are commonly interpreted as evidence of burning in the local and regional environment (Clark & Royall, 1996). The definition of what is considered 'local' versus 'regional' is depended on the site-specific setting and conditions, important factors include topography and prevailing wind direction (Whitlock & Larsen, 2001). In the case of Lake Lanoto'o, the macrocharcoal signal could be derived from two sources: (a) burning within the small catchment (0.23 km²) immediately around the lake and (b) burning on the coast c. 9 km to the south; fires > 0.02 km² can generate convective columns > 1,000 m (Palmer & Northcutt, 1975) that are capable of transporting macrocharcoal c. 10 km (Clark, 1988). It seems, however, unlikely that macrocharcoal material could reach Lake Lanoto'o from beyond the shores of Upolu as the main neighbouring island is c. 50 km north-west. Microcharcoal, however, is known to travel 10s kms from its source (Clark, 1988), so could have reached Lake Lanoto'o from fires anywhere on Upolu or on a nearby island.

The first appearance of macrocharcoal in the Lake Lanoto'o sediments occurs at c. 2,700 cal BP, and is (within analytical uncertainty) within the dates from the earliest archaeological evidence for human occupation on Upolu (Figure 3). The close agreement between the macrocharcoal and the archaeological evidence suggests that humans were necessary to provide a source of ignition and/or sustain fire on Samoa, and mirrors similar patterns seen on Vanuatu, New Caledonia and Fiji (Hope, Stevenson, & Southern, 2009). The abundance of macrocharcoal found within the Upolu sediments is low (below 10 particles

per cm³) when compared with abundances found in sediments known to be associated with large-scale landscape clearance (above > 200 particles per cm³) on Mauritius (Gosling et al., 2017). The relatively low abundance of macrocharcoal on Upolu suggests that either fire activity within the lake catchment was very limited, or that larger scale fires elsewhere on the island contributed material via long-distance transport. Both interpretations fit with the idea that initial colonizers focused on coastal areas (Cochrane et al., 2016).

Archaeological evidence indicates that settlements had appeared throughout the Samoan archipelago by c. 2,100 cal BP (Rieth & Hunt, 2008). However, during the Samoan Dark Ages (c. 1500–1000 cal BP), there is a comparative absence of archaeological evidence on Upolu at the coast. Intriguingly, the largest peak in macrocharcoal (by area) in the Lake Lanoto'o sediments occurs during the Samoan Dark Age period (c. 1,200 cal BP) and macrocharcoal was found in 40% of the samples analysed during this time window (Figure 3). The continued presence of charcoal within the Lake Lanoto'o sediments confirms that humans continued to be present on the island during the Samoan Dark Ages, and corresponds with preliminary evidence of increased inland settlement at this time (Morrison et al., 2015). The idea of more widespread past human populations on Upolu is supported by recent analysis of LiDAR data which shows a wider distribution of human made structures across the island than was previously thought (Jackmond et al., 2018).

The microcharcoal record follows the major trend of the macrocharcoal with persistent occurrence only after the first archaeology, that is, microcharcoal is above background levels in all samples after 2900–2700 cal BP (Figure 3). However, the microcharcoal record suggests that fire was present on Upolu, and/or nearby islands, prior to the start of the archaeological record (background levels are

exceeded in six of the 20 pre-archaeology samples analysed). The large early peak in microcharcoal at c. 4,200 cal BP is not mirrored in the macrocharcoal record, but is coincident with a shift in the pollen assemblage and the first appearance of an unknown seed (Figure 4). The change in the pollen assemblage is driven by a replacement of Myrtaceae with Moraceae/Urticaceae, both common components of the montane and lowland forests, which perhaps indicates that fire was impacting ecosystems at lower elevations. The Type-1 plant remains (probably a grass seed, *M. Prebble* pers. comm.) could indicate a new arrival on the Upolu, or be indicative of a plant becoming more successful under the changed conditions. The early peak in microcharcoal, and associated vegetation changes, could be tentatively interpreted as indicative of a short-lived human visit to Upolu (or a nearby island) or due to climatic changes around c. 4,200 cal BP; however, both explanations remain open to discussion:

- If a short-lived human visit is invoked, then this would place people on Upolu c. 1,200 years before the earliest archaeological evidence on the island (Petchey & Kirch, 2019) and prior to the current earliest estimates of the colonization of Remote Oceania (c. 3,000 cal BP, Sheppard, Chiu, & Walter, 2015; 3500–2800 cal BP Anderson, 2009). The closest dated archaeological evidence in the South Pacific prior to c. 4,200 cal BP comes from the Solomon Islands, > 3,000 km west, which has been inhabited for around 5,000 years (Gray et al., 2009). Consequently, a small population would have had to make a long leap to have arrived on Upolu by c. 4,200 cal BP to be responsible for the charcoal particles.
- If a climate explanation is invoked, the elevated global aridity event around c. 4,200 cal BP could be responsible (de Menocal, 2001); however, independent indicators of precipitation from the Lake Lanoto'o core suggest this was the wettest period since sediment accumulation began (Hassall, 2017). To make Upolu wet while increasing aridity (and burning) elsewhere in the South Pacific could be possible given a southward shift in the ITCZ and SPCZ (Emile-Guy et al., 2016; Sachs et al., 2018) which would have resulted in wetter conditions on Upolu and allowed microcharcoal transport from arid areas.

Interestingly, there are distinct increases in fire (charcoal abundance) at two sites on Fiji, Volivoli and Navatu, at c. 5,200 and c. 4,000 cal BP, respectively, which are attributed to lightning strikes during drier El Niño conditions (Hope et al., 2009). This and the absence of archaeological or sedimentary evidence to support early human populations on intervening islands currently favours the climatic hypothesis; however, alternatively this peak may just represent a chance fire event caused by volcanic activity or a lightning strike somewhere in the region.

4.2 | The impact of humans on the ecosystems of Upolu

Lake Lanoto'o has a diameter of c. 400 m suggesting that around half of the pollen captured within the sediments likely came from further than 100 m from the lake (termed 'regional' following Jacobson & Bradshaw,

1981). The prevailing winds from the south-east likely transport pollen upslope and consequently bias, and expand, the range of the signal to vegetation found on the southern side of the island. The pollen data indicate that Moraceae/Urticaceae, Myrtaceae, *Weinmannia* and ferns were the major components of the terrestrial vegetation for most the last c. 10,500 years (Figure 4). Significant changes are observed in all of these taxa before, and after, the first archaeological evidence of humans on Upolu indicating a naturally dynamic vegetation mosaic.

The certain arrival of humans on Upolu c. 2900–2700 cal BP, as indicated by the archaeological and the macrocharcoal record (Figure 3), is coincident with changes in the relative abundance of terrestrial taxa commonly found in montane and lowland forests and a climatic drying (Hassall, 2017). Following the initial replacement of Myrtaceae with Moraceae/Urticaceae, the subsequent gradual increase in Cyatheaceae pollen is the most notable change. The gradual increase in the abundance of Cyatheaceae interestingly mirrors the pattern observed in the Galapagos (Restrepo et al., 2012) and Mo'orea (Stevenson, Benson, Athens, Kahn, & Kirch, 2017), and the increase in fern species more generally found on Rimitara (Austral Islands) (Prebble & Wilmschurst, 2009) and on Atiu, Mangaia and Rarotonga in the Cook Islands (Fujiki et al., 2014; Kirch & Ellison, 1994; Parkes, 1997). The Cyatheaceae and fern signals on these islands have been interpreted as indicative of an opening up of the landscape by humans and a similar explanation seems likely on Upolu.

The gradual nature of the suggested landscape opening on Upolu indicates an incremental human impact that mirrors trajectories of change observed on Fiji (Roos, Field, & Dudgeon, 2016), but is in contrast to abrupt impacts recorded in Rapa Nui (Flenley & King, 1984; Rull, 2016). It is likely that, in all situations, the ratio between the human population size and the amount of available land and coastal areas plays an important role on the degree of impact. Smaller islands are therefore likely to be more vulnerable to rapid landscape transformation by the arrival of humans. The incremental nature of terrestrial ecosystem change on Upolu suggests that the initial human populations may have been quite small relative to the island size, mirroring inferences drawn from data related to the size of the language phylogenies (Gray et al., 2009) and the low number of archaeological sites found during this early period (Cochrane et al., 2016; Leach & Green, 1989). Initial human impact on Hawaiian Islands exhibits a similar spatial pattern with rapid changes seen to occur shortly after occupation in coastal areas (Athens, Ward, & Wickler, 1992) while remote inland areas remain relatively unaffected (Selling, 1948).

The major component of the algal community within Lake Lanoto'o for most of the last c. 10,500 years is *Botryococcus* (Figure 5). There is no significant change in the algal or cyanobacteria community composition or concentration at, or following the first archaeological evidence of humans on Upolu (c. 2,800 cal BP). The absence of any significant change in the algae/cyanobacteria of Lake Lanoto'o during the period of human occupation suggests that human activity at, or near, the lake did not impact water quality or aquatic ecosystems. The absence of any discernible impact on the aquatic community is commensurate with the interpretation from the charcoal record of a low level, or absence, of humans at Lake Lanoto'o.

Our data support the view that the impact of the arrival of humans on islands is strongly controlled by the local scale and conditions of each island (Kennett, Anderson, Prebble, Conte, & Southon, 2006; Prebble, 2006). On larger islands, extensive coastal landscapes buffer rapid modification by, initially small, colonizing populations; however, as populations grow the intensity and extent of landscape change inevitably increases. Remote locations on islands, such as Lake Lanoto'o, consequently appear to be buffered by the geography against major human induced ecosystem change and are thus important sites of native biodiversity reflected in the protected status of this site.

4.3 | Non-human drivers of ecosystem change on Upolu

Humans seem to have played no role in modifying ecosystems on Upolu prior to c. 2,800 cal BP. However, since significant changes are recorded in the palaeoecological record, it is therefore necessary to

look for alternative explanations (Figure 6). Independent sedimentological evidence from Lake Lanoto'o provides some insights into the likely drivers of these changes (Figure 3).

Three volcanic events have been identified through cryptotephra within the Lake Lanoto'o sediments, but no discernable response is found in either the terrestrial or aquatic communities (Figures 4 and 5). Similar sized lakes in tropical settings have been shown to suffer community turnover in response to the deposition of volcanic tephra (Matthews-Bird et al., 2017). The absence of a response on Upolu likely reflects a comparatively low input of volcanic material. The highest concentration of cryptotephra was found between AD 1869 and 1888 (81–62 cal BP) and could represent a precursor to the documented eruption on Savai'i in AD 1911 (Venzke, 2013).

The presence of siliceous sand in the Lake Lanoto'o sediments at c. 6,700 cal BP is soon after a rapid decline in the abundance of algal and cyanobacteria found within the Lake Lanoto'o sediments (Figure 5). This section of the core is also subject to the greatest uncertainty

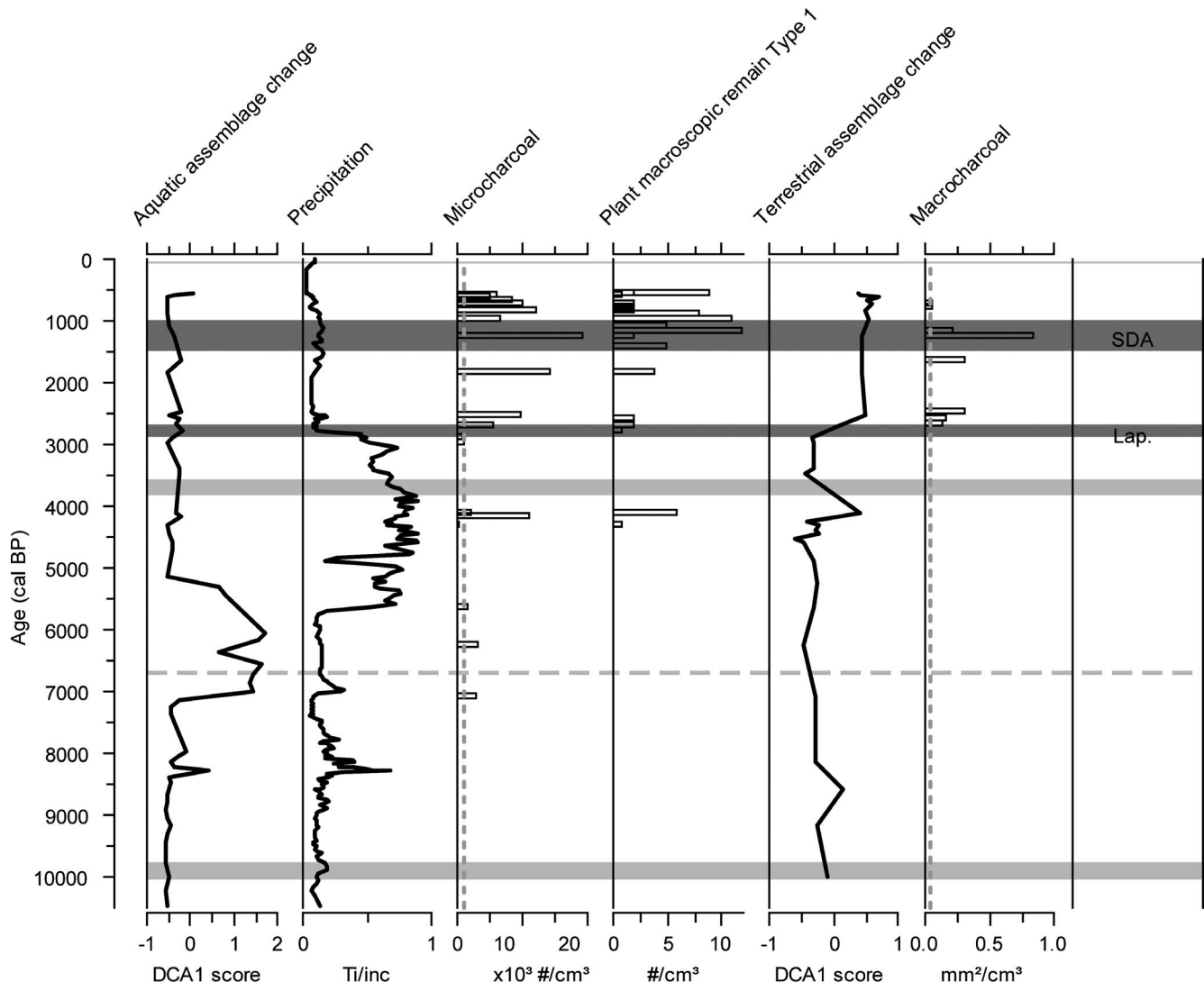


FIGURE 6 Composite diagram characterizing abiotic and biotic environmental change on Upolu (Samoa) over the last c. 10,500 years. Notation follows Figure 3

within the age versus depth model (Figure 2). The presence of sand and reversed radiocarbon dates may indicate that a significant perturbation of the sediment occurred, such as a landslide, which altered the water quality and caused the turnover and decline in the algal and cyanobacteria community. Following this rapid decline, the abundance of algae and cyanobacteria remained low within the Lake Lanoto'o record for c. 1,200 years. The recovery of the algal and cyanobacteria community at c. 5,300 cal BP is coincident with an increase in the concentration of titanium and magnetic susceptibility within the lake sediments (Figure 3), which represents increased in-wash of soil from the catchment as a result of a prolonged wetter period (Hassall, 2017), and likely resulted in a freshening of the lake.

The vegetation communities on Pacific islands have been shown to fluctuate in response to variations in past climate regime. On Tahiti, drier and cooler climates during the late Pleistocene (c. 45,000–41,000 years ago) saw an increased dominance of grasses, ferns and sedges (Prebble et al., 2016), while droughts associated with the Medieval Climate Anomaly (AD 800–1250/1150–700 cal BP) resulted in a loss of moisture demanding *Cyathea* ferns (Restrepo et al., 2012). In the Lake Lanoto'o core, precipitation has been interpreted as being high between c. 5,500 and 2,500 years ago (Hassall, 2017; Ti/inc curve Figure 3). The elevated precipitation through this period does not appear to have resulted in any significant change in the vegetation community (Figure 6). This suggests that while island ecosystems of the South Pacific are vulnerable to drought events, elevated precipitation on the levels experienced during the Holocene were not sufficient to drive species turnover or effect a major change in the balance of the community composition.

5 | CONCLUSIONS

Despite low abundance, the macrocharcoal record from Lake Lanoto'o detects the first human occupation of Upolu confirmed by direct archaeological evidence. The persistence of a strong charcoal signal through the Samoan Dark Ages suggests that people persisted on the island through this period. The close correlation between charcoal and human occupation of Upolu lends further weight to the argument that the investigation of ancient charcoal preserved in the sedimentary records is an effective method for detecting human occupation of ecosystems that do not naturally carry fire, even when the human populations are small.

Comparison of terrestrial and aquatic ecosystem change with the archaeological record and fire history of Upolu suggests that the arrival of humans on the island did not have a major impact on ecosystems in the central, higher elevation areas of the island. Our data support a simple model of decreasing human impact away from coastal areas towards high mountain environments with a gradual, but continual, process of opening up of the landscape; this model is in contrast to rapid, island wide, impacts identified on some other small islands. The inferred spatial gradient in human impact suggests that remote areas, such as Lake Lanoto'o, were buffered against human-induced ecosystem change and are thus important sites of understanding native biodiversity.

The long-term ecological dynamics observed in the aquatic community of Lake Lanoto'o seems to be driven by internal (sedimentological) and external (climatological) factors, rather than by human factors. In contrast the terrestrial ecosystems seem to be unresponsive to increased precipitation during the middle Holocene. The absence of major abrupt changes in the terrestrial ecosystem composition, and the likely natural drives of changes seen in the aquatic ecosystems, suggests that the early occupation of Upolu by humans did not have a significant ecological impact close to Lake Lanoto'o.

ACKNOWLEDGEMENTS

Permission for this investigation was granted by the Ministry of Natural Resources and the Environment (MNRE) Division of Environment and Conservation, Government of Samoa. Fieldwork in Samoa was supported by Grants to JDH from the Explorers Club Exploration Fund Grant, Gilchrist Expedition Grant, and Royal Geographical Society (with IBG) Monica Cole Grant, to PGL from the Quaternary Research Association (QRA), to DAS for JDH Studentship (NERC), and University of Southampton. DAS acknowledges the support of the NERC Radiocarbon Facility NRCF010001 and specifically dates provided under allocation numbers 2004.0416, 1799.0414, 1900.0415. We would like to acknowledge the help provided by the MNRE specifically the late Lesaisaea Niualuga Evaimalo, and Josie Hill and her family for their support, without which this work would not have been possible. The authors would also like to thank the John Flenley tribute special issue editor, Prof. Mark Bush (Florida Institute of Technology), for considering our research for inclusion, and two anonymous reviewers for their helpful and positive comments that improved the manuscript.

DATA AVAILABILITY STATEMENT

Data available from the Dryad Data Repository: <https://doi.org/10.5061/dryad.51c59zw4j> (Gosling et al., 2019).

ORCID

William D. Gosling  <https://orcid.org/0000-0001-9903-8401>
 David A. Sear  <https://orcid.org/0000-0003-0191-6179>
 Pete G. Langdon  <https://orcid.org/0000-0003-2724-2643>
 Melanie J. Leng  <https://orcid.org/0000-0003-1115-5166>
 Anna J. Bourne  <https://orcid.org/0000-0003-1506-6160>
 Crystal N. H. McMichael  <https://orcid.org/0000-0002-1064-1499>

REFERENCES

- Anderson, A. (2009). The rat and the octopus: Initial human colonization and the prehistoric introduction of domestic animals to Remote Oceania. *Biological Invasions*, 11, 1503–1519. <https://doi.org/10.1007/s10530-008-9403-2>
- Anderson, A., Gagan, M., & Shulmeister, J. (2007). Chapter 8: Mid-Holocene cultural dynamics and climatic change in the Western Pacific. In D. G. Anderson, K. A. Maasch, & D. H. Sandweiss (Eds.), *Climate change and cultural dynamics: A global perspective on Mid-Holocene transitions* (pp. 265–296). London: Academic Press.

- Anderson, E. (1952). *Plants, Man and Life*. Berkeley: University of California Press.
- APSA Members. (2007). *The Australasian Pollen and Spore Atlas V1.0*. Canberra: Australian National University.
- Argiriadis, E., Battistel, D., McWethy, D. B., Vecchiato, M., Kirchgeorg, T., Kehrwald, N. M., ... Barbante, C. (2018). Lake sediment fecal and biomass burning biomarkers provide direct evidence for prehistoric human-lit fires in New Zealand. *Scientific Reports*, 8, 12113. <https://doi.org/10.1038/s41598-018-30606-3>
- Athens, J. S., Ward, J. V., & Wickler, S. (1992). Late Holocene lowland vegetation, O'ahu, Hawai'i. *New Zealand Journal of Archaeology*, 14, 9–34.
- Blaauw, M., & Christen, J. A. (2011). Flexible paleoclimate age-depth models using an autoregressive gamma process. *Bayesian Analysis*, 6, 457–474. <https://doi.org/10.1214/11-ba618>
- Blockley, S. P. E., Pyne-O'Donnell, S. D. F., Lowe, J. J., Matthews, I. P., Stone, A., Pollard, A. M., ... Molyneux, E. G. (2005). A new and less destructive laboratory procedure for the physical separation of distal glass tephra shards from sediments. *Quaternary Science Reviews*, 24, 1952–1960. <https://doi.org/10.1016/j.quascirev.2004.12.008>
- Burley, D., Edinborough, K., Weisler, M., & Zhao, J. (2015). Bayesian modeling and chronological precision for Polynesian settlement of Tonga. *PLoS ONE*, 10(3), e0120795. <https://doi.org/10.1371/journal.pone.0120795>
- Burney, D. A., Burney, L. P., Godfrey, L. R., Jungers, W. L., Goodman, S. M., Wright, H. T., & Jull, A. J. T. (2004). A chronology for late prehistoric Madagascar. *Journal of Human Evolution*, 47, 25–63. <https://doi.org/10.1016/j.jhevol.2004.05.005>
- Canter-Lund, H., & Lund, J. W. (1995). *Freshwater algae: Their microscopic world explored*. Bristol: Biopress Ltd.
- Clark, J. S. (1988). Particle motion and the theory of charcoal analysis: Source area, transport, deposition, and sampling. *Quaternary Research*, 30, 67–80. [https://doi.org/10.1016/0033-5894\(88\)90088-9](https://doi.org/10.1016/0033-5894(88)90088-9)
- Clark, J. S., & Royall, P. D. (1996). Local and regional sediment charcoal evidence for fire regimes in presettlement North-Eastern America. *Journal of Ecology*, 84, 365–382.
- Cochrane, E. E., Kane, H., Fletcher, C., Horrocks, M., Mills, J., Barbee, M., ... Tautunu, M. M. (2016). Lack of suitable coastal plains likely influenced Lapita (~2800 cal BP) settlement of Sāmoa: Evidence from south-eastern 'Upolu. *The Holocene*, 26, 126–135. <https://doi.org/10.1177/0959683615596841>
- Colinvaux, P. A., De Oliveira, P. E., & Moreno, J. E. (1999). *Amazon Pollen Manual and Atlas*. New York, NY: Harwood Academic Press.
- Croudace, I. W., Rindby, A., & Rothwell, R. G. (2006). ITRAX: Description and evaluation of a new multi-function X-ray core scanner. *Geological Society, London, Special Publications*, 267, 51–63. <https://doi.org/10.1144/GSL.SP.2006.267.01.04>
- Croudace, I. W., Warwick, P. E., & Morris, J. E. (2012). Evidence for the preservation of technogenic tritiated organic compounds in an estuarine sedimentary environment. *Environmental Science & Technology*, 46, 5704–5712. <https://doi.org/10.1021/es204247f>
- Davidson, J. M. (1969). Settlement patterns in Samoa before 1840. *The Journal of the Polynesian Society*, 78, 44–82.
- Davidson, J. M. (1979). Chapter 4: Samoa and Tonga. In J. D. Jennings (Ed.), *The Prehistory of Polynesia* (pp. 82–109). Cambridge: Harvard University Press.
- de Menocal, P. B. (2001). Cultural responses to climate change during the Late Holocene. *Science*, 292, 667–673. <https://doi.org/10.1126/science.1059287>
- Dearing, J. A. (1994). *Environmental magnetic susceptibility: Using the Bartington MS2 system*. Kenilworth: Chi Publishing.
- Emile-Geay, J., Cobb, K. M., Carré, M., Braconnot, P., Leloup, J., Zhou, Y., ... Tudhope, A. (2016). Links between tropical Pacific seasonal, inter-annual and orbital variability during the Holocene. *Nature Geoscience*, 9, 168–173. <https://doi.org/10.1038/ngeo2608>
- Flenley, J. R., & King, S. M. (1984). Late Quaternary pollen records from Easter Island. *Nature*, 307, 47–50. <https://doi.org/10.1038/307047a0>
- Fujiki, T., Okuno, M., Moriwaki, H., Nakamura, T., Kawai, K., McCormack, G., ... Maoate, P. T. (2014). Vegetation changes viewed from pollen analysis in Rarotonga, Southern Cook Islands, Eastern Polynesia. *Radiocarbon*, 52, 699–708. <https://doi.org/10.2458/56.17444>
- García-Olivares, V., López, H., Patiño, J., Alvarez, N., Machado, A., Carracedo, J. C., ... Emerson, B. C. (2017). Evidence for mega-landslides as drivers of island colonization. *Journal of Biogeography*, 44, 1053–1064. <https://doi.org/10.1111/jbi.12961>
- Gosden, C. (1993). Understanding the settlement of Pacific Islands in the Pleistocene. In M. A. Smith, M. Spriggs, & B. Frankhauser (Eds.), *Sahul in review: Pleistocene archaeology in Australia, New Guinea and Island Melanesia*, Occasional Papers in Prehistory No (24th ed., pp. 131–136). Canberra: Department of Prehistory, Australian National University.
- Gosling, W. D., de Kruif, J., Norder, S. J., de Boer, E. J., Hooghiemstra, H., Rijdsdijk, K. F., & McMichael, C. N. H. (2017). Mauritius on fire: Tracking historical human impacts on biodiversity loss. *Biotropica*, 49, 778–783. <https://doi.org/10.1111/btp.12490>
- Gosling, W. D., Sear, D. A., Hassall, J. D., Langdon, P. G., Bönner, M. N. T., Driessen, T. D., ... McMichael, C. N. H. (2019). Data from: Human occupation and ecosystem change on Upolu (Samoa) during the Holocene. Dryad Data Repository, <https://doi.org/10.5061/dryad.51c59zw4j>
- Graves, M. W., & Addison, D. J. (1995). The Polynesian settlement of the Hawaiian Archipelago: Integrating models and methods in archaeological interpretation. *World Archaeology*, 26, 380–399. <https://doi.org/10.1080/00438243.1995.9980283>
- Gray, R. D., Drummond, A. J., & Greenhill, S. J. (2009). Language phylogenies reveal expansion pulses and pauses in Pacific settlement. *Science*, 323, 479–483. <https://doi.org/10.1126/science.1166858>
- Green, R. (2002). A retrospective view of settlement pattern studies in Samoa. In T. N. Lidefeged, & M. W. Graves (Eds.), *Pacific landscapes. Archaeological approaches* (pp. 127–152). Los Osos: Easter Island Foundation, Bearsville Press.
- Hassall, J. D. (2017). *Static or dynamic: Reconstructing past movement of the South Pacific Convergence Zone*. Southampton, UK: University of Southampton. PhD Thesis. <https://eprints.soton.ac.uk/id/eprint/415345>
- Hawkins, J. W. (1976). Tectonic setting and petrology of Samoa-Tonga-Fiji region. *SOPAC Technical Bulletin*, 2, 141–152.
- Hogg, A. G., Hua, Q., Blackwell, P. G., Buck, C. E., Guilderson, T. P., Heaton, T. J., ... Zimmerman, S. R. H. (2013). ShCal13 Southern Hemisphere calibration, 0–50,000 cal yr BP. *Radiocarbon*, 55(4), 1889–1903. https://doi.org/10.2458/azu_js_rc.55.16783
- Hope, G., Stevenson, J., & Southern, W. (2009). Chapter 4: Vegetation histories from the Fijian Islands: Alternative records of human impact. In G. Clark, & A. Anderson (Eds.), *Terra Australis* (31st ed., pp. 63–86). Canberra: ANU ePress.
- Huebert, J. M., & Allen, M. S. (2016). Six centuries of anthropogenic forest change on a Polynesian high island: Archaeological charcoal records from the Marquesas Islands. *Quaternary Science Reviews*, 137, 79–96. <https://doi.org/10.1016/j.quascirev.2016.01.017>
- Jackmond, G., Fonoti, D., & Tautunu, M. M. (2018). Samoa hidden past: LiDAR confirms inland settlement and suggests larger populations in pre-contact Samoa. *Journal of the Polynesian Society*, 127, 73–90.
- Jacobson, J. G. L., & Bradshaw, R. H. W. (1981). The selection of sites for paleovegetational studies. *Quaternary Research*, 16, 80–96. [https://doi.org/10.1016/0033-5894\(81\)90129-0](https://doi.org/10.1016/0033-5894(81)90129-0)
- Jennings, J. D., Holmer, R., & Jackmond, G. (1982). Samoan village patterns: Four examples. *The Journal of the Polynesian Society*, 91, 81–102.
- Kear, D. (1967). Geological notes on Western Samoa. *New Zealand Journal of Geology and Geophysics*, 10, 1446–1451. <https://doi.org/10.1080/00288306.1967.10423228>
- Kear, D., & Wood, B. L. (1959). The geology and hydrogeology of Western Samoa. *New Zealand Department of Scientific and Industrial Research Bulletin*, 63, 1–92.

- Kelly, R. F., Higuera, P. E., Barrett, C. M., & Hu, F. S. (2011). A signal-to-noise index to quantify the potential for peak detection in sediment-charcoal records. *Quaternary Research*, 75, 11–17. <https://doi.org/10.1016/j.yqres.2010.07.011>
- Kennett, D., Anderson, A., Prebble, M., Conte, E., & Southon, J. (2006). Prehistoric human impacts on Rapa, French Polynesia. *Antiquity*, 80, 340–354. <https://doi.org/10.1017/S0003598X00093662>
- Kirch, P. V. (2017). *On the road of the winds an archaeological history of the Pacific Islands before European contact* (2nd ed.). Oakland, California: University of California Press.
- Kirch, P. V., & Ellison, J. (1994). Palaeoenvironmental evidence for human colonisation of remote Oceanic islands. *Antiquity*, 68, 310–321. <https://doi.org/10.1017/S0003598X00046615>
- Lagomauitumua, F., Seuseu, S. K., & Faasaoia, T. (2011). Chapter 12: Samoa. In J. Rischbieth (Ed.), *Climate change in the Pacific: Scientific assessment and new research*, Volume 2: Country Reports (pp. 185–198). Australia: Australian Bureau of Meteorology, Commonwealth Scientific and Industrial Research Organisation.
- Lamb, A. L. (2004). Determination of organic and carbonate content in soils and sediments by loss on ignition (LOI). NERC Isotope Geosciences Laboratory Report 197.
- Leach, H. M., & Green, R. C. (1989). New information for the Ferry Berth site, Mulifauna, Western Samoa. *The Journal of the Polynesian Society*, 98, 319–330.
- Matisoo-Smith, E. (2015). Ancient DNA and the human settlement of the Pacific: A review. *Journal of Human Evolution*, 79, 93–104. <https://doi.org/10.1016/j.jhevol.2014.10.017>
- Matthews-Bird, F., Brooks, S. J., Gosling, W. D., Gulliver, P., Mothes, P., & Montoya, E. (2017). Aquatic community response to volcanic eruptions on the Ecuadorian Andean flank: Evidence from the palaeoecological record. *Journal of Paleolimnology*, 58, 437–453. <https://doi.org/10.1007/s10933-017-0001-0>
- Medeanic, S. (2006). Freshwater algal palynomorph records from Holocene deposits in the coastal plain of Rio Grande do Sul, Brazil. *Review of Palaeobotany and Palynology*, 141, 83–101. <https://doi.org/10.1016/j.revpalbo.2006.03.012>
- Moore, P. D., Webb, J. A., & Collinson, M. E. (1991). *Pollen analysis* (2nd ed.). Oxford: Blackwell Scientific.
- Morrison, A. E., Rieth, T., Dinapoli, B., & Cochrane, E. E. (2015). Revisiting Samoan settlement patterns during the post Lapita period. In *8th International Lapita Conference*, Port Vila, Vanuatu: University of the South Pacific.
- Mueller-Dombois, D., & Fosberg, F. R. (1998). *Vegetation of the tropical Pacific islands*. New York, NY: Springer-Verlag
- Nunn, P. D. (2007). The A.D. 1300 event in the Pacific Basin. *Geographical Review*, 97, 1–23. <https://doi.org/10.1111/j.1931-0846.2007.tb00277.x>
- Oksanen, J., Blanchet, F. G., Friendly, M., Kindt, R., Legendre, P., McGlinn, D., ... Wagner, H. (2017). *vegan: community ecology package, version, 2.4-2*. Retrieved from <https://CRAN.R-project.org/package=vegan>
- Olson, D. M., Dinerstein, E., Wikramanayake, E. D., Burgess, N. D., Powell, G. V. N., Underwood, E. C., ... Kassem, K. R. (2001). Terrestrial ecoregions of the world: A new map of life on Earth. *BioScience*, 51, 933–938. [https://doi.org/10.1641/0006-3568\(2001\)051\[0933:TEOTWA\]2.0.CO;2](https://doi.org/10.1641/0006-3568(2001)051[0933:TEOTWA]2.0.CO;2)
- Palmer, T. Y., & Northcutt, L. I. (1975). Convection columns above large experimental fires. *Fire Technology*, 11, 111–118. <https://doi.org/10.1007/BF02589941>
- Parkes, A. (1997). Environmental change and the impact of Polynesian colonization: Sedimentary records from Central Polynesia. In P. V. Kirch, & T. L. Hunt (Eds.), *Historical ecology in the Pacific Islands: Prehistoric environmental and landscape change* (pp. 166–199). Newhaven, CT: Yale University Press.
- Petchey, F. J. (2001). Radiocarbon determinations from the Malifauna Lapita site, Upolu, Western Samoa. *Radiocarbon*, 43, 63–68. <https://doi.org/10.1017/s0033822200031635>
- Petchey, F., & Kirch, P. V. (2019). The importance of shell: Redating of the To'aga site (Ofu Island, Manu'a) and a revised chronology for the Lapita to Polynesian Plainware transition in Tonga and Sāmoa. *PLoS ONE*, 14, e0211990. <https://doi.org/10.1371/journal.pone.0211990>
- Pouličková, A., Žižka, Z., Hašler, P., & Benada, O. (2007). Zygnematalean zygosporae: Morphological features and use in species identification. *Folia Microbiologica*, 52, 135–145. <https://doi.org/10.1007/BF02932152>
- Prebble, M. (2006). *Islands, floras and history: A contribution to the environmental history of the Austral Islands*. PhD Thesis, Canberra, Australia: The Australian National University. <https://doi.org/10.25911/5d7638f0593e1>
- Prebble, M., Anderson, A. J., Augustinus, P., Emmitt, J., Fallon, S. J., Furey, L. L., ... Porch, N. (2019). Early tropical crop production in marginal subtropical and temperate Polynesia. *Proceedings of the National Academy of Sciences of the United States of America*, 116, 8824–8833. <https://doi.org/10.1073/pnas.1821732116>
- Prebble, M., Whitau, R., Meyer, J., Sibley-Punnett, L., Fallon, S., & Porch, N. (2016). Abrupt late Pleistocene ecological and climate change on Tahiti (French Polynesia). *Journal of Biogeography*, 43, 2438–2453. <https://doi.org/10.1111/jbi.12807>
- Prebble, M., & Wilmshurst, J. M. (2009). Detecting the initial impact of humans and introduced species on island environments in Remote Oceania using palaeoecology. *Biological Invasions*, 11, 1529–1556. <https://doi.org/10.1007/s10530-008-9405-0>
- R Core Team. (2018). *R: A language and environment for statistical computing R foundation for statistical computing*. Vienna. Retrieved from www.r-project.org
- Rasband, W. (2008). *ImageJ: Image processing and Analysis in Java*. Research Services Branch, National Institute of Mental Health. Retrieved from <http://rsbweb.nih.gov/ij/>
- Restrepo, A., Colinvaux, P., Bush, M., Correa-Metrio, A., Conroy, J., Gardener, M. R., ... Overpeck, J. (2012). Impacts of climate variability and human colonization on the vegetation of the Galapagos Islands. *Ecology*, 93, 1853–1866. <https://doi.org/10.1890/11-1545.1>
- Rieth, T. M., & Hunt, T. L. (2008). A radiocarbon chronology for Sāmoan prehistory. *Journal of Archaeological Science*, 35, 1901–1927. <https://doi.org/10.1016/j.jas.2007.12.001>
- Roos, C. I., Field, J. S., & Dudgeon, J. V. (2016). Anthropogenic burning, agricultural intensification, and landscape transformation in Post-Lapita Fiji. *Journal of Ethnobiology*, 36, 535–554. <https://doi.org/10.2993/0278-0771-36.3.535>
- Roubik, D. W., & Moreno, P. J. E. (1991). *Pollen and Spores of Barro Colorado Island*. Monographs in Systematic Botany 36. Missouri Botanical Garden.
- Rull, V. (2016). Natural and anthropogenic drivers of cultural change on Easter Island: Review and new insights. *Quaternary Science Reviews*, 150, 31–41. <https://doi.org/10.1016/j.quascirev.2016.08.015>
- Sachs, J., Blois, J., McGee, T., Wolhowe, M., Haberle, S., Clark, G., & Atahan, P. (2018). Southward shift of the Pacific ITCZ during the Holocene. *Paleoceanography and Paleoclimatology*, 33, 1383–1395. <https://doi.org/10.1029/2018PA003469>
- Selling, O. H. (1948). *On the late Quaternary history of the Hawaiian vegetation*. Honolulu, Hawaii: University of Stockholm. PhD Thesis.
- Sheppard, P. J., Chiu, S., & Walter, R. (2015). Re-dating Lapita movement into Remote Oceania. *Journal of Pacific Archaeology*, 6, 26–36.
- Spriggs, M. (2014). Geomorphic and archaeological consequences of human arrival and agricultural expansion on Pacific islands: A reconsideration after 30 years of debate. In S. Haberle, J. Stevenson, & M. Prebble (Eds.), *Altered ecologies: Fire, climate and human influence*

- on terrestrial landscapes, *Terra Australis* (32nd ed., pp. 240–252). Canberra: Australian National University Press.
- Stearns, H. T. (1944). Geology of the Samoan Islands. *GSA Bulletin*, 55, 1279–1332. <https://doi.org/10.1130/GSAB-55-1279>
- Stevenson, J., Benson, A., Athens, J. S., Kahn, J., & Kirch, P. V. (2017). Polynesian colonization and landscape changes on Mo'orea, French Polynesia: The Lake Temae pollen record. *The Holocene*, 27, 1963–1975. <https://doi.org/10.1177/0959683617715690>
- Stockmarr, J. (1971). Tablets with spores used in absolute pollen analysis. *Pollen et Spore*, XIII, 615–621.
- Summerhayes, G. R., Field, J. H., Shaw, B., & Gaffney, D. (2017). The archaeology of forest exploitation and change in the tropics during the Pleistocene: The case of Northern Sahul (Pleistocene New Guinea). *Quaternary International*, 448, 14–30. <https://doi.org/10.1016/j.quaint.2016.04.023>
- Terry, J. P., Kostaschuk, R. A., & Garimella, S. (2006). Sediment deposition rate in the Falefa River basin, Upolu island, Samoa. *Journal of Environmental Radioactivity*, 86, 45–63. <https://doi.org/10.1016/j.jenvrad.2005.07.004>
- van Geel, B. (1976). Fossil spores of Zygnemataceae in ditches of a pre-historic settlement in Hoogkarspel (The Netherlands). *Review of Palaeobotany and Palynology*, 22, 337–344. [https://doi.org/10.1016/0034-6667\(76\)90029-4](https://doi.org/10.1016/0034-6667(76)90029-4)
- van Geel, B. (1978). A palaeoecological study of Holocene peat bog sections in Germany and The Netherlands, based on the analysis of pollen, spores and macro- and microscopic remains of fungi, algae, cormophytes and animals. *Review of Palaeobotany and Palynology*, 25, 1–120. [https://doi.org/10.1016/0034-6667\(78\)90040-4](https://doi.org/10.1016/0034-6667(78)90040-4)
- Venzke, E., (Ed.). (2013). *Global Volcanism Program: Volcanoes of the World*, v. 4.7.2. Smithsonian Institution, <https://doi.org/10.5479/si.GVP.VOTW4-2013>.
- Wallin, P., & Martinsson-Wallin, H. (2007). Settlement patterns – social and ritual space in prehistoric Samoa. *Archaeology in Oceania*, 42, 83–89. <https://doi.org/10.1002/j.1834-4453.2007.tb00004.x>
- Whistler, W. A. (1992). Vegetation of Samoa and Tonga. *Pacific Science*, 46, 159–178. <https://hdl.handle.net/10125/720>
- Whitlock, C., & Larsen, C. (2001). Charcoal as a fire proxy. In J. P. Smol, H. J. B. Birks, W. M. Last, R. S. Bradley, & K. Alverson (Eds.), *Tracking environmental change using lake sediments Volume 3: Terrestrial, algal and siliceous indicators* (pp. 75–98). Dordrecht/Boston/London: Kluwer Academic Publishers.
- Wilmshurst, J. M., Hunt, T. L., Lipo, C. P., & Anderson, A. J. (2011). High-precision radiocarbon dating shows recent and rapid initial human colonization of East Polynesia. *Proceedings of the National Academy of Sciences*, 108, 1815–1820. <https://doi.org/10.1073/pnas.1015876108>
- Wright, A. C. S. (1963). Soil and Land use of Western Samoa. *New Zealand Soil Bureau Bulletin*, 22, 1–191.
- Zhang, Z. H., Leduc, G., & Sachs, J. P. (2014). El Niño evolution during the Holocene revealed by a biomarker rain gauge in the Galápagos Islands. *Earth & Planetary Science Letters*, 404, 420–434. <https://doi.org/10.1016/j.epsl.2014.07.013>

BIOSKETCH

William D. Gosling is a palaeoecologist and biogeographer mainly focused on Quaternary environmental change in the tropics. He is Head of Department of Ecosystem & Landscape Dynamics at the University of Amsterdam, and more can be found about his research at www.ecologyofthepast.info.

Authors' contributions: The overall research program was led by PI DAS. The palaeoecological research was designed by WDG and CNHM. Sediments were collected and physical properties analysed by DAS, JDH and PGL. Palaeoecological data were generated as part of an MSc Environmental Biology (Utrecht University) internship project (TD), a BSc Future Planet Studies (University of Amsterdam) dissertation project (ZvK), and two BSc Biology (University of Amsterdam) dissertation projects (KN, MNTB) all supervised by WDG and CNHM at the Institute for Biodiversity & Ecosystem Dynamics. Carbon and nitrogen data were generated by MJL and radionuclide and Itrax data by IWC and JDH. Cryptotephra data were generated by AJB. The manuscript was conceived and written by WDG, and developed with input from all co-authors.

How to cite this article: Gosling WD, Sear DA, Hassall JD, et al. Human occupation and ecosystem change on Upolu (Samoa) during the Holocene. *J Biogeogr.* 2020;00:1–15. <https://doi.org/10.1111/jbi.13783>

APPENDIX 1

Abundant macroscopic plant remains recovered from sediments of Lake Lanoto'o (Upolu, Samoa): (a) Fern sporangia, (b) unknown seed Type 1, and (c) unknown seed Type 2.

